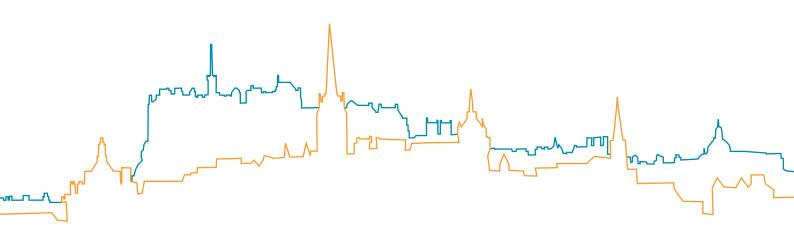




# EDINBURGH LOCAL DEVELOPMENT PLAN **SECOND PROPOSED ACTION PROBABILE** UPDATED MAY 2015











The Action Programme sets out actions to deliver the Plan.

The Report of Conformity explains how the Council carried out engagement activities as stated in its Development Plan Scheme.

The Environmental Report Addendum provides further information on the selection of new housing sites.

See the documents and other information at: www.edinburgh.gov.uk/localdevelopmentplan



Published in 2014

Published in 2013



Published in 2011



Second Proposed Action Programme

Updated May 2015

# Contents

The Action Programme is set out in five sections:

#### 1. Introduction

#### 2. How to use the Action Programme

#### 3. City wide transport proposals

• Including Tram, Edinburgh Glasgow Improvement Project (EGIP) and the Orbital Bus route.

#### 4. Strategic Development Areas

• Proposals within the City Centre, Edinburgh Waterfront, West Edinburgh, and South East Edinburgh.

#### 5. Elsewhere across the city

• Proposals in Queensferry, South West Edinburgh, other housing, economic and school actions, other active travel actions and other greenspace actions

#### 6. Policies

• Actions to deliver the policies set out within the Plan.


# 1. Introduction

This is the Second Proposed Action Programme which accompanies the Second Proposed Edinburgh Local Development Plan (LDP). Section 21 of the Planning etc. (Scotland) Act 2006 requires planning authorities to prepare an Action Programme setting out how the authority proposes to implement their LDP. A proposed version must accompany a proposed plan and the Council must publish the first Action Programme within 3 months of the adoption of the LDP.

The Council recognises that adopting the LDP is not the end of the story; development plans need to be deliverable, not just present good ideas. The challenge in tough economic times is to deliver effective sites, key priorities and developments to support the aims of the Plan.

The Action Programme is intended to help align the delivery of the Local Development Plan with corporate and national investment in infrastructure. It will be used by the Council as a delivery mechanism to lever the best possible outcome for the city and to coordinate development proposals with the infrastructure and services needed to support them.

It is intended that this Action Programme will be a live working document, and will be annually reviewed. Actions, including identified costs, set out within this action programme are subject to review and change. The Action Programme will be reported to the Council's Planning Committee and to other relevant committees for approval on an annual basis.



# 2. How to use the Action Programme

The Action Programme sets out actions to help mitigate the impact of strategic and planned growth and to deliver the policies and proposals identified within the Proposed Plan.

Local Development Plan Policies Del 1 (Developer Contributions) and Policy Del 2 (Retrospective Developer Contributions) set out the Council's approach to the provision of infrastructure and improvements associated with development, taking account of current economic conditions.

Further guidance is also available in the Council's non-statutory guidance on Developer Contributions and Affordable Housing.

## **Strategic Infrastructure Actions**

The Action Programme identifies strategic road, tram, school and public realm infrastructure improvements which are needed to support development across a wide area. Where multiple developments will need to fund the delivery of these actions, Contribution Zones have been established within which legal agreements will be used to secure developer contributions.

\* denotes estimated costs at April 2015 which include modelled inflation and contingency for the life of the project.

## Site-specific Actions

For each of the development sites identified within the Plan, the Action Programme identifies site specific transport, shopping and greenspace actions which are required to mitigate the impact of the development.

# 3. City Wide Transport Proposals

#### Action

#### Delivery

# Edinburgh Tram (T1)

• The Plan safeguards long term extensions to the network connecting with the waterfront and to the south east.

# Edinburgh Glasgow Improvement Project (EGIP) (T2)

- The Edinburgh Glasgow Improvement Programme (EGIP) is a comprehensive package of improvements to Scotland's railway infrastructure.
- Within Edinburgh, the LDP identifies three long term safeguards to support the project:
  - To support wider development to the West of Edinburgh adjacent to the airport, a new station will be established at Gogar.
  - 2. The Almond Chord to the south of Dalmeny will allow Glasgow and Dunblane services to access Edinburgh Gateway Station and will increase public transport accessibility to West Edinburgh from West and Central Scotland.
  - 3. Part of the Abbeyhill branchline to the east of the city centre is needed for new turnback facilities to allow reversing of trains.

## Rail Halts at: Portobello, Piershill and Meadowbank (T3)

• LDP Safeguard. Required to ensure development does not prejudice future re-use of existing abandoned halts. Re-introduction of passenger services is not currently considered viable by the rail authority but this may change.

# South Suburban halts (T3)

• LDP Safeguard. Required to ensure development does not prejudice future re-use of existing abandoned halts. Re-introduction of passenger services is not currently considered viable by the rail authority but this may change.

# **Orbital Bus Route (T3)**

• The Orbital Bus Route will create an east-west public transport link across the city. A disused railway line between Danderhall

Who: CEC Timescale: Line 1a complete.

Who: Network Rail Timescale: 2019 onwards Cost: Part of a £650m package Funding: Transport Scotland

Who: Network Rail Timescale: No timescale for delivery Cost: Not identified Funding: Not identified

Who: Network Rail Timescale: No timescale for delivery Cost: Not identified Funding: Not identified

Who: SEStran, CEC, Midlothian, East Lothian, and the City Bypass at Straiton is safeguarded in the LDP for appropriate public transport use or use as a cycle / footpath.

Transport Scotland Timescale: No timescale for delivery Cost: Not identified Funding: Not identified

# 4a. City Centre Strategic Development Area

The proposed plan provides support for four major development opportunities in the City Centre (Proposals CC1 – CC4). With the exception of Quartermile where development is well underway, the plan sets out key development principles to guide any new or revised proposals on these important sites.

#### **Site-specific Actions**

#### Action

#### Delivery

# St James Quarter (CC 1)

- 04.06.2009 Outline planning permission was granted for the redevelopment and refurbishment of the St James Quarter including retail, leisure and culture, hotel, offices, food and drink, residential, and other related ancillary uses and the refurbishment of the existing department store.
- Detailed approval of siting and maximum height of building blocks, points of vehicular access and egress and location of pedestrian routes has also been given (Application reference – 08/03361/OUT).

# Who: Henderson Global Investors Timescale: The final approval of matters specified in conditions relating to the permission is expected in June 2015. CPO hearings September 2015.

# Caltongate (CC 2)

- 27.03.2014 Planning permission was granted for the redevelopment/demolition/erection of buildings for mixed use development comprising hotels, retail and commercial, business, community uses, leisure, landscaping/public realm and other associated works (Application reference – 13/03407/FUL). This permission relates to land adjacent to New Street, Canongate and East Market Street.
- 27.03.2014 Planning permission was granted for the redevelopment/erection of buildings for mixed use development including offices, retail and commercial, non-residential institutions, leisure and other associated uses, landscaping/public realm and other associated works (Application reference – 13/03406/FUL). This permission relates to land adjacent to New Street.

# Fountainbridge(CC 3)

- 22.09.2011 Planning permission was granted for the proposed erection of student residence (117 flats) with student centre and associated ancillary facilities, access, infrastructure and landscaping, a retail unit, a community facility (with ancillary cafe) and a public park (Application reference – 11/00123/FUL).
- 09.04.2014 Planning permission was granted for a proposed new secondary school, associated facilities and ancillary development

Who: Artisan REI Timescale: Under construction.

Who: The EDI Group Limited Timescale: student flats completed. PAN for mixed use development submitted 24.01.2014. (Application reference – 13/05207/AMC).

 24.01.2014 – Planning applications have been submitted for planning permission in principle for mixed use development comprising retail, financial services, food and drink, office/light industrial, hotel, housing, community use, leisure, public house (non-classified use) and associated parking, open space, infrastructure and public realm works (14/02814/PPP)

# Quartermile (CC 4)

- Cycle facilities £34,000
- Signalised crossing £55,000
- School contribution £219,320

Who: Moorfield Timescale: under construction Cost/ Funding: S75 contributions collected

# 4b Edinburgh Waterfront Strategic Development Area

The proposed LDP continues to support the regeneration of Granton Waterfront and part of Leith Waterfront for housing and other uses.

## **Leith and Granton Waterfront**

#### **Transport Actions**

#### **Edinburgh Waterfront Promenade (T8)**

 New and upgraded sections of waterfront promenade at Granton, Leith and Portobello Who: CEC / Developers Timescale: up to 2038, some sections at complete Cost: TBC Funding: CEC / Developer

## Leith Waterfront

#### **Transport Actions**

#### New street in Leith Docks (T15)

• LDP Safeguard. Required to support development of Leith Waterfront (EW1b, c, d, e). Extension to Ocean Drive. Route identified within Leith Docks Development Framework and NETAP. Currently subject to review as part of the current masterplan and technical feasibility study of the Port of Leith.

#### Craigentinny – Leith Links Cycle link. (Leith to Portobello) (T8)

• LDP Safeguard

#### Salamander Cycle Link (T8)

• LDP Safeguard

#### **Couper Street – Citadel Place (T8)**

LDP Safeguard

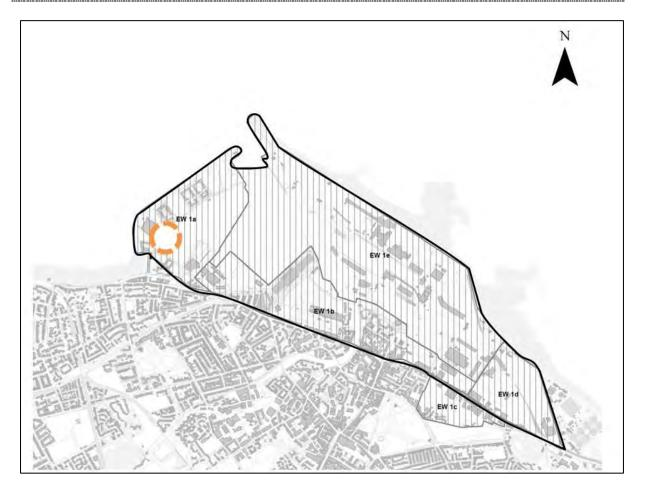
Who: CEC / Forth Ports / developers Timescale: With dvpt Cost: £15m Funding: Tax Incremental Finance (TIF)

Who: CEC / Developers Timescale: TBC Cost: TBC Funding: TBC

Who: CEC / Developers Timescale: TBC Cost: TBC Funding: TBC

Who: CEC / Developers Timescale: TBC Cost: TBC Funding: TBC

#### **Education Actions**



#### New Western Harbour ND primary school (SCH 5)

• New primary school to be provided as part of major housingled regeneration proposals at Leith Waterfront Who: Leith developers Timescale: TBC Cost: TBC Funding: TBC

# Western Harbour (EW 1a)

#### **Site-specific Actions**

#### Action

- Leith Western Harbour Central Park (GS2)
- New local centre (S3)

#### Delivery

Who: Barratt East Scotland + Ashfield Land Ltd / Port Of Leith/ A B Leith Ltd Timescale: TBC Cost: TBC Funding: TBC

# Central Leith (EW 1b)

#### **Transport Actions**

#### Action

#### Central Leith site specific transport actions

- Tram £663,000
- Transport Infrastructure £412,153
- TRO £5,000

#### Salamander Place (EW 1c)

#### **Transport Actions**

#### Action

#### Salamander Place site specific transport actions

- City Car Club £16,500
- Improvements to vehicular and pedestrian movements in the vicinity of the development and the surrounding road network £434,000
- Transport Action Plan £9,091
- TRO £2,000
- Tram £928,740

#### **Education Actions**

- St Mary's RC Primary £31,460
- Leith Academy £228,400
- Holyrood RC £28,550

#### **Greenspace Actions**

#### Leith Links Seaward Extension (GS3)

 New Park - Southern section to be delivered as part of mixed use development (07/03238/FUL)

# Seafield Industrial Area (EW 1d)

#### Action

 Waste management / combined heat and power safeguard (RS3)

#### Delivery

Who: Forth Ports Timescale: with dvpt Cost / Funding: S75 contributions collected

Delivery

Who: Teague Developments Timescale: with dvpt Cost / Funding: S75 contributions collected

Who: Teague Developments Timescale: with dvpt Cost / Funding: S75 contributions collected

Who: Teague Developments (1<sup>st</sup> phase) Timescale: with dvpt Cost: To be established Funding: S75

#### Delivery

LDP Safeguard only

# Northern and Eastern Docks (EW 1e)

#### Action

• Industrial / renewable energy

#### Granton Waterfront

#### **Transport Actions**

#### Waterfront Avenue to Granton Rail path link (T8)

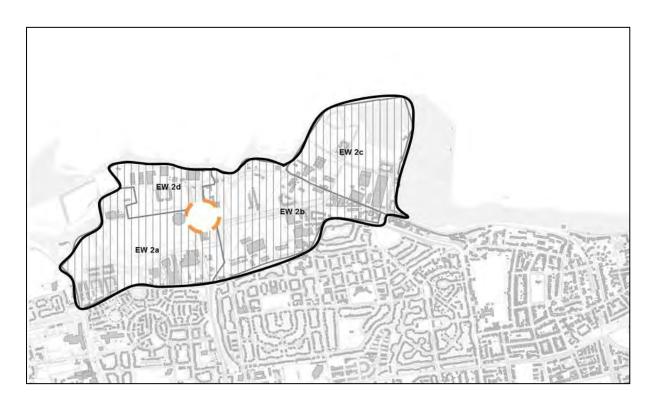
• LDP Safeguard for active travel.

LDP Safeguard only

Delivery

Who: CEC / Developers Timescale: TBC Cost: £100,000 Funding: TBC

#### **Education Actions**



#### New Waterfront Avenue (ND) Primary School.

• New primary school to be provided as part of major housingled regeneration proposals at Granton Waterfront Who: CEC / Developers Timescale: TBC Cost: TBC Funding: TBC

#### **Shopping Actions**

#### **New Granton Local Centre**

• Creation of a new local centre at Granton Waterfront.

LDP Safeguard only

# Forth Quarter (EW 2a)

#### Action

 LDP safeguard for housing led mixed use development. Nearly 800 homes already built along with offices, superstore and a new park

# Central Development Area (EW 2b)

#### Action

• LDP safeguard for housing led mixed use development. Some housing completed along a new avenue.

#### Delivery

Who: Forth Ports Timescale: Under construction Cost / Funding: S75 collected

#### Delivery

Who: CEC Timescale: under construction Cost / Funding: S75 contributions collected

# Granton Harbour (EW 2c)

#### Action

• LDP safeguard housing –led mixed use development. Some housing development in accordance with an approved master plan.

#### Delivery

Who: CEC Timescale: under construction Cost / Funding: S75 contributions collected

## North Shore (EW 2d)

#### Action

• LDP safeguard. Opportunity for housing-led mixed use development. Implementation of this proposal unlikely to come forward in the short term.

#### Delivery

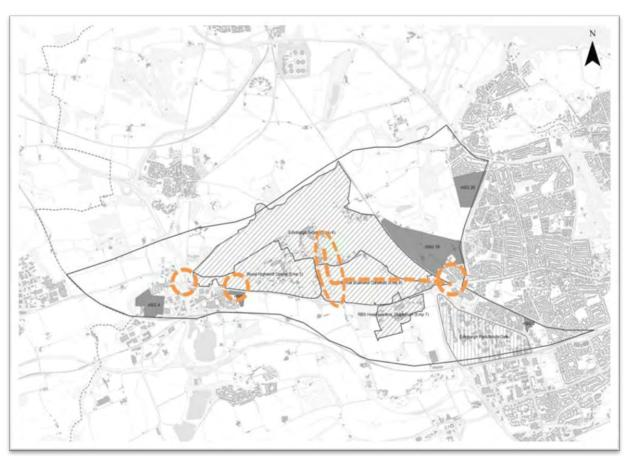
Who: CEC Timescale: TBC Cost / Funding: S75

# 4c West Edinburgh Strategic Development Area

West Edinburgh currently includes a number of major existing uses such as the Airport, the Royal Highland Centre, RBS at Gogarburn, the Gyle shopping centre, and the business and industrial areas of Edinburgh Park, South Gyle and Newbridge. The Proposed LDP also supports housing development on two greenfield sites at Maybury and Cammo and as part of business led mixed use proposals in the International Business Gateway (IBG) and Edinburgh Park/South Gyle.

# Edinburgh Airport, Royal Highland Centre, IBG, RBS Gogarburn

#### **Transport Actions**



West Edinburgh Transport Contribution Zone (WETCZ)

#### Action

#### Eastfield Road and Dumbells junction (T9)

- Land for additional carriageway to be provided on land to east of existing road line
- Existing dumbbells to be replaced by signalised roundabout with two bridges carrying A8 over the roundabout and a 3 lane capacity
- Widening on A8 approaches to and possibly through junction to provide bus priority.

#### Delivery

Who: Edinburgh Airport, IBG, RHSGTimescale: With dvptCost: Not identifiedFunding: WETCZ

#### Gogar Link Road (T10)

• Largely single carriageway through IBG with some widening to allow public transport priority.

#### A8 additional junction (T11)

• New junction on A8 west of dumbbells to serve RHC development north and, in the future, south of the A8.

#### Improvements to Newbridge Roundabout (T12)

• Improvements to provide public transport priority and/or enhanced lane capacity on M9 and A8.

#### Improvements to Gogar Roundabout (T13)

 Likely to include extra lane on inside of existing roundabout. May also require some widening of approaches.

#### **Bus Priority Measures on M8 and A89**

 Identified with in the Rural West Edinburgh Local Plan Alteration June 2011 and the West Edinburgh Transport Appraisal

#### East Craigs Estate junction at Maybury Drive

Who: Edinburgh Airport, IBG, RHSG Timescale: With development Cost: £37.2m Funding: WETCZ

Who: Edinburgh Airport, IBG, RHSG Timescale: 2014-2017 Cost: £1.8m Funding: WETCZ

Who: Edinburgh Airport, IBG, RHSG Timescale: Evaluation of options by 2013 Cost: £5m Funding: WETCZ

Who: Edinburgh Airport, IBG, RHSG Timescale: 2014-2017 Cost: £0.3m Funding: WETCZ / Action also applies to Edinburgh Park / South Gyle

Who: Edinburgh Airport, IBG, RHSG Timescale: 2014-2017 Cost: £0.3m Funding: WETCZ / Action also applies to Edinburgh Park / South Gyle

Who: CEC Timescale: TBC Cost: TBC Funding: TBC

#### **Greenspace Actions**

#### Action

#### Gogar Burn (GS7)

• Proposed diversion of the Gogar Burn as shown on the Proposals Map.

#### Delivery

Who: Edinburgh Airport / SEPA / CEC / SNH Timescale: 2018-2022 Cost: £22m Funding: Edinburgh Airport / SEPA / CEC / SNH

# International Business Gateway (IBG) (Emp 6)

#### **Transport Actions**

#### Action

#### **IBG Site specific transport actions**

- New footpath / cycle path along A8 Glasgow Rd
- Upgrade bus facilities along A8 Glasgow Road
- Bus only access via Edinburgh Gateway Station, tram interchange
- Tram stop within Development

#### **Greenspace Actions**

#### Action

#### **IBG Open Space (GS6)**

- The West Edinburgh Landscape Framework (approved in December 2011) identifies strategic landscape design and open space requirements. Three main areas of open space are proposed as key elements of the International Business Gateway: 1) along A8 corridor
  - 2) central parkland and
  - 3) archaeology park.

#### Delivery

Who: IBG Developers Timescale: With development Cost: Not identified Funding: Not identified

## Delivery

Who: New Ingliston Ltd / Murray Estates / FSH Frogmore / CEC Timescale: PPP & masterplan expected March/April 2014 Cost: 2m Funding: Not identified

# Edinburgh Park / South Gyle (Del 5) Maybury (HSG 19) and Cammo (HSG 20)

#### **Transport Actions**



Barton Maybury Transport Contribution Zone 2 (BMTCZ)

#### Action

#### Maybury Junction (T17)

- Increase junction capacity, including consideration of access from Turnhouse Road, and efficiency of traffic signals.
- Provide bus priority and better provision for pedestrians and cyclists.

#### **Craigs Road Junction (T18)**

- Improvements to Craigs Road and increased junction capacity/bus priority at junction with Maybury Road.
- New signalised cross roads allowing bus, pedestrian and cycle access to and from Craigs Road.

#### **Barnton Junction (T19)**

 Increase junction capacity based on increasing the efficiency of the traffic signals through installation of MOVA (Microprocessor Optimised Vehicle Actuation)

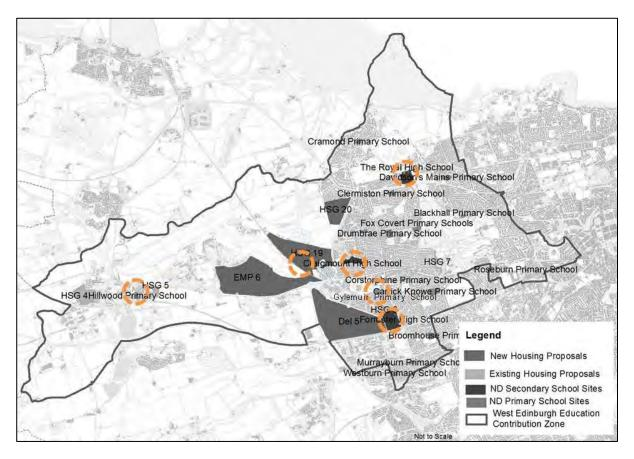
#### Delivery

Who: Maybury/Cammo/ South Gyle Timescale: with dvpt Cost: £1,500,000\* Funding: BMTCZ

Who: Maybury / Cammo / South Gyle Timescale: with dvpt Cost: £500,000\* Funding: BMTCZ

Who: Maybury/Cammo / South Gyle Timescale: with dvpt Cost: £500,000\* Funding: BMTCZ

#### **Education Actions**



West Edinburgh Education ND Contribution Zone (WEECZ) with actions

#### Action

#### New Maybury (ND) primary school (SCH6)

 A 21 class (three stream) primary school and 60/60 nursery. Located towards the eastern end of the Maybury housing site, to the south of Turnhouse Road. Land requirements to be established. Catchment area to be established and taken from greenfield sites and existing catchments of Cramond and Corstophine primary schools.

#### **Extension to Gylemuir (ND) Primary School**

• 4 class extension (including 1 GP space) to Gylemuir Primary School. Additional land requirement to be established. Catchment area for Gylemuir Primary to be extended.

#### **Extension to Hillwood (ND) Primary School**

 Three class extension. Additional land requirement to be established. Catchment area for Hillwood Primary to be extended.

#### Delivery

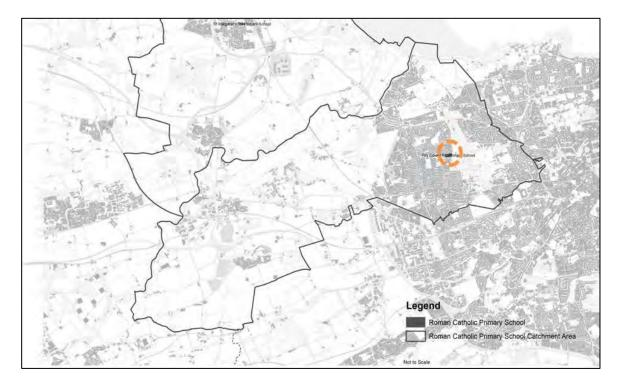
Who: Sites within WEECZ Timescale: with dvpt Cost: £16,651,722\* Funding: WEECZ

Who: Maybury / Cammo / South Gyle/ WEECZ Timescale: with dvpt Cost: £1,114,948\* Funding: WEECZ

Who: Maybury / Cammo / South Gyle/ WEECZ Timescale: with dvpt Cost: £914,080\* Funding: WEECZ

#### **High School Extension (ND)**

 Extensions to ND secondary schools - additional capacity will be required in the secondary schools serving the area to accommodate an estimated 441 additional nondenominational pupils from the new sites in the LDP. Further detailed assessment is necessary to determine where the additional capacity would be best provided; either at The Royal High School, Craigmount High School or Forrester High School or a combination across some, or all, of these schools. Who: Maybury / Cammo / South Gyle/ WEECZ Timescale: with dvpt Cost: £16,917,137\* Funding: WEECZ

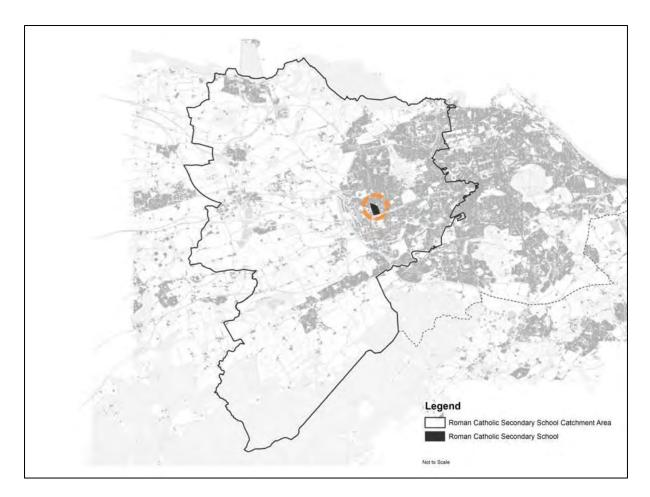


West Edinburgh Education RC Primary Contribution Zone (WEERCCZ) with actions

#### Extension to Fox Covert (RC) Primary

2 class extension to accommodate additional RC pupils. Additional land requirements to be established.

Who: Maybury / Cammo / South Gyle/ WEECZ Timescale: with dvpt Cost: £815,841\* Funding: WEECZ



West Edinburgh Education RC Secondary Contribution Zone (WEERCCZ) with actions

#### **Extension to St Augustines (RC) High School**

 Additional capacity will be required at St Augustine's RC High School to accommodate an estimated 77 additional RC pupils from the new sites in the LDP. The necessity for further additional capacity at the school has been identified from the new sites in the Queensferry area (see below). Who: WEECZ / QECZ Timescale: with dvpt Cost: £2,953,786\* Funding: WEECZ

# Edinburgh Park / South Gyle (Del 5)

#### **Transport Actions**

#### Action

#### Edinburgh Park / South Gyle site specific transport actions

- Edinburgh Park Gogarburn pedestrian cycle link
- Adoptable roads to be brought up to standard.
- Bus infrastructure provide new facilities on internal roads.
- Internal CPZ, integrated parking/traffic management.

Note – also required to contribute to Gogar roundabout.

#### Delivery

Who: Edinburgh Park / South Gyle Timescale: with dvpt Cost: Not identified Funding: Developer

# Maybury (HSG 19)

#### **Transport Actions**

#### Action

#### Maybury site specific transport actions

- Maybury Edinburgh Gateway Station pedestrian / cycle route
- South-west side of Turnhouse Road pedestrian cycle path
- TRO for lower speed limit along Turnhouse Road
- Bus route Craigs Road/Turnhouse Rd
- Upgrade bus infrastructure on Turnhouse Rd
- New footway/cycleway along south-west side of Turnhouse Road
- 3no. crossing facilities Turnhouse Rd and Craigs Rd at Maybury Rd

#### **Greenspace Actions**

#### Action

- Cammo Walk link (south) New Green Corridor between proposed pedestrian cycle bridge and south end of Cammo Walk.
- Other new greenspaces with masterplan, includes semi-natural Greenspace along northern edge of site

# Cammo (HSG 20)

#### **Transport Actions**

#### Action

#### Cammo site specific transport actions

- TRO for lower speed limit along Maybury Road
- Bus infrastructure on Maybury Road / peak period bus capacity
   Bodectrian crossing facilities on Maybury Road (pedectrian cycle)
- Pedestrian crossing facilities on Maybury Road /pedestrian cycle connections to east.
- Cammo Walk link (north) Cammo to Craigs Road section

#### Delivery

Who: Maybury Timescale: with dvpt Cost: Not identified Funding: Developer

Who: Maybury Timescale: with dvpt Cost: Not identified Funding: Developer

#### Delivery

Delivery

Who: Cammo Timescale: with dvpt Cost: Not identified Funding: Developer

# 4d South East Edinburgh Strategic Development Area

The proposed LDP incorporates a number of existing housing developments at Greendykes, mixed use regeneration at Craigmillar and life sciences related business development at Edinburgh BioQuarter. The proposed LDP allocates a number of additional housing sites; two sites along the Burdiehouse corridor, three sites along Gilmerton corridor, three sites at Newcraighall and one site on Council owned open space at Moredunvale Road.

# South East Edinburgh Actions

#### **Transport and Greenspace Actions**



South East Edinburgh Transport and Greenspace actions

#### Action

#### Sherrifhall Junction Upgrade (T14)

• Grade separation

#### Delivery

Who: To be established at SDP level. Timescale: TBC Cost: Not identified Funding: Strategic contribution zone

#### West of Fort Kinnaird Road to the Wisp (T16)

 LDP Safeguard for new link road between The Wisp and Newcraighall Road to improve traffic conditions on the approaches to Fort Kinnaird retail park.

#### South East Wedge Parkland (GS4)

 Land around Craigmillar/Greendykes retained in the green belt will be landscaped to provide multi-functional parkland, woodland and country paths linking with parallel developments in Midlothian.

#### Niddrie Burn Parkland (GS5)

• River restoration and public transport link. Further landscaping may be required.

Who: CEC Timescale: with dvpt Cost: Not identified Funding: Not established

#### Who: CEC

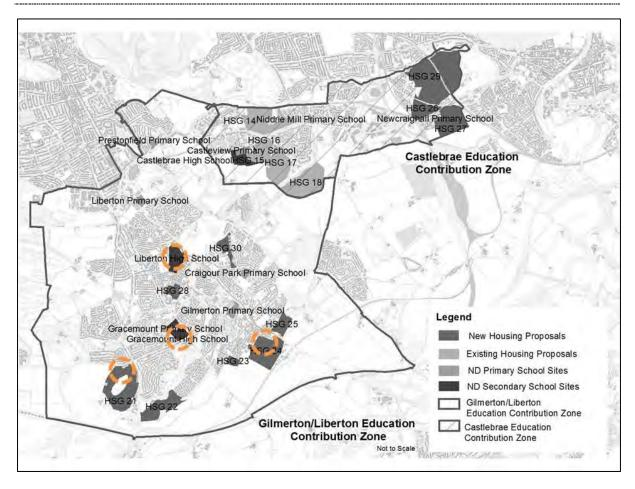
Timescale: TBC - Currently at Feasibility Stage Cost: Not identified. Funding: CEC/ Scottish Enterprise /Developers

#### Who: CEC

Timescale: 2010-2015 Basic engineering works underway Cost: £1,000,000 Funding: S75 / developers

# South East Edinburgh housing sites

## **Education Actions – Option 1**



Gilmerton / Liberton Education Contribution Zone Option 1 (GLECZ01)

#### Action

#### New Gilmerton (ND) primary school (SCH 7)

A 7 class (single stream) and 30/30 nursery primary school. Land requirements to be established.

#### New Broomhill (ND) primary school (SCH 8)

A 9 class primary school and 40/40 nursery. Land requirements to be established.

#### **Extension to South East Edinburgh High Schools**

Additional capacity will be required in the secondary schools serving the area to accommodate an estimated 260 additional non-denominational pupils from the new sites in the LDP. Further detailed assessment is necessary to determine where the additional capacity would be best provided; either at Liberton High School or Gracemount High School or a combination across both of these schools.

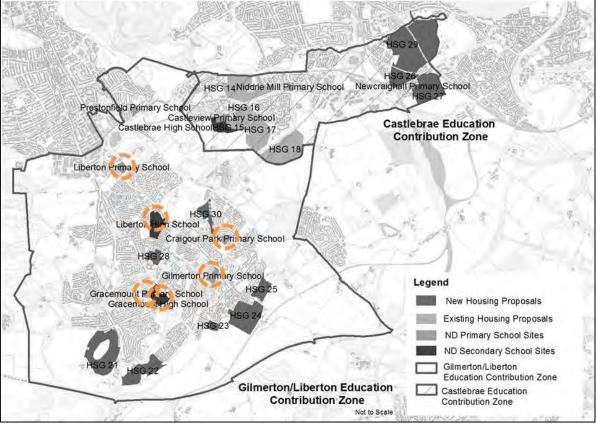
#### **Education Actions – option 2**



Who: Developer Timescale: with dvpt Cost: £8,294,887\* Funding: GLECZ01

Who: Developer Timescale: with dvpt Cost: £9,817,776\* Funding: GLECZ01

Who: WEECZ / QECZ Timescale: with dvpt Cost: £9,344,342\* Funding: GLECZ01



Gilmerton / Liberton Education Contribution Zone Option 2 (GLECZ)

# Extension to Gilmerton (ND) primary school

Extend Gilmerton Primary School to 4 stream

**Extension to Gracemount (ND) primary school** Extend Gracemount Primary School to 4 stream.

Extension to Liberton and Craigour Park if required due to catchment changes

**Extension to South East Edinburgh High Schools** 

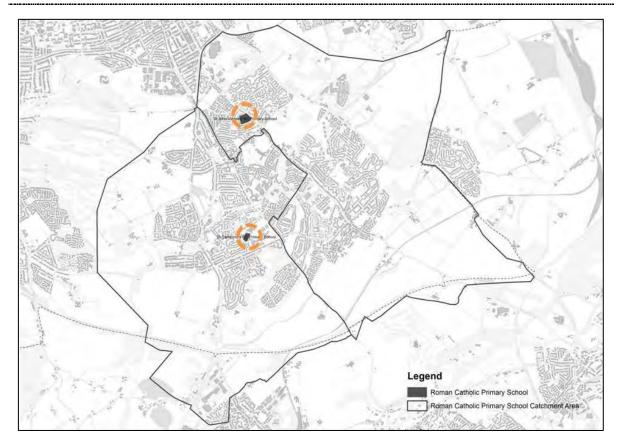
Additional capacity will be required in the secondary schools serving the area to accommodate an estimated 260 additional non-denominational pupils from the new sites in the LDP. Further detailed assessment is necessary to determine where the additional capacity would be best provided; either at Liberton High School or Gracemount High School or a combination across both of these schools. Who: Developer Timescale: with dvpt Cost: tbc through feasibility study Funding: GLECZ02

Who: Developer Timescale: with dvpt Cost: tbc through feasibility study Funding: GLECZ02

Who: Developer Timescale: with dvpt Cost: tbc through feasibility study Funding: GLECZ02

Who: WEECZ / QECZ Timescale: with dvpt Cost: £9,344,342\* Funding: GLECZ02

#### **Education Actions – RC**



SE Edinburgh Education RC Primary Contribution Zone (SEERCCZ) with actions

#### Extension to St John's Vianney (RC) Primary School

1 class extension to accommodate additional RC pupils. Additional land requirements to be established.

#### Extension to St Catherine's (RC) Primary School

3 class extension to accommodate additional RC pupils. Additional land requirements to be established.

Who: Developers Timescale: with dvpt Cost: £366,714\* Funding: GLECZ

Who: Developer Timescale: with dvpt Cost: £927,436\* Funding: GLECZ

# Broomhills (HSG 21) Burdiehouse (HSG 22)

#### **Transport Actions**



#### Action

#### **Burdiehouse Junction (T21)**

• Reconfiguration of junction to ease congestion for north to south traffic

#### Delivery

Who: CEC / developer Timescale: With dvpt Cost: £500000\* Funding: SEETCZ1

# Broomhills (HSG 21)

## Action

#### **Broomhills site-specific transport actions**

- Secure pedestrian and cycleway access from Old Burdiehouse Road linking to Burdiehouse Burn path [Broomhills Road]
- Secure pedestrian and cycleway access from Old Burdiehouse

#### Delivery

Who: Barrats / David Wilson Homes Timescale: With dvpt Cost: TBC Road linking to Broomhills Road

- Street improvements to Burdiehouse Road
- Upgrade bus stops on Burdiehouse Road

#### **Greenspace Actions**

#### Action

**Broomhills Park (GS9)** 

New Park

## **Burdiehouse (HSG 22)**

#### **Transport Actions**

#### Action

#### Burdiehouse site-specific transport actions

- (T8) Cycleway safeguard (A720 underpass Burdiehouse Burn path link) -off-site multi user path connection to link the site with path networks in Midlothian via Straiton Pond Street improvements and pedestrian crossing on Burdiehouse Road
- Pedestrian cycleway access across site from Straiton path to Burdiehouse Burn at both the east and west edges of the site
- Upgrade bus stops on Burdiehouse Rd and Frogston Rd East. Enhance peak capacity.
- Bus route through site and bus gate.

#### Funding: Broomhills

#### Delivery

Who: Barrats / DavidWilson HomesTimescale: With dvptCost: TBCFunding: Broomhills

#### Delivery

Who: Hallam Land Management / Barrats Timescale: With dvpt Cost: TBC Funding: Burdiehouse

# Gilmerton Dykes Road (HSG 23) Gilmerton Station Road (HSG 24) Drum (HSG 25)

## **Transport Actions**



#### Action

#### **Gilmerton Crossroads (T20)**

Reconfiguration of junction with access and parking strategy for Drum Street to alleviate congestion caused by parked cars close to the junction.

# Gilmerton Station Road (HSG 24) and Drum (HSG 25)

#### **Transport Actions**

#### Action

## Gilmerton Rd / Drum Street Junction capacity upgrade

• Junction improvement.

#### Delivery

Who: CEC / developer Timescale: With dvpt Cost: £500,000\* Funding: SEETCZ1

#### Delivery

Who: developer Timescale: With dvpt Cost: TBC Funding: Drum/ Gilmerton Station Road

#### Access and parking strategy for Drum Street

• Junction improvement.

#### Who: developer Timescale: With dvpt Cost: TBC Funding: Drum/ Gilmerton Station Road

# Gilmerton Dykes Road (HSG 23)

#### **Transport Actions**

#### Action

#### Gilmerton Dykes Road site-specific transport actions

- Cycle link Gilmerton Road to Laswade Road
- Upgrade bus stops on Laswade Rd/Gilmerton Rd
- Enhance peak period bus capacity on Gilmerton Road
- New footway along Gilmerton Dykes Road.

# **Gilmerton Station Road (HSG 24)**

#### **Transport Actions**

#### Action

#### **Gilmerton Station Road site-specific transport actions**

- Drum Street cycle pedestrian crossing and connecting cycle pedestrian path through site to link to Mutli-user path to Straiton
- TRO for lower speed limit on Gilmerton Station Road
- Upgrade bus stops and peak capacity on Gilmerton Road
- Safeguard land along Gilmerton Road frontage for potential bus priority scheme
- New footway along Gilmerton Station Rd
- Pedestrian crossing facilities on Gilmerton Rd

#### Delivery

Delivery

Who: Mactaggart & Mickel Timescale: With dvpt Cost: TBC Funding: Gilmerton Station Road

Who: Cruden Homes Timescale: With dvpt Cost: TBC Funding: Gilmerton Dykes Road

# Drum (HSG 25)

#### **Transport Actions**

#### Action

#### Drum site-specific transport actions

- Cycle link Gilmerton Road to Laswade Road
- Cycle link Drum Street to SE Wedge Parkland
- Upgrade bus stops and enhance peak capacity on Gilmerton Road

# Ellen's Glen Road (HSG 28)

#### **Transport Actions**

#### Action

#### Ellen's Glen Road site-specific transport actions

- Upgrade existing bus stops in Lasswade Road.
- Upgrade existing S/B bus stop and provide new N/B bus stop in Gilmerton Road.
- New footway along east boundary frontage of site.
- Widening and upgrade of existing footway along Ellen's Glen Road

#### Delivery

Who: South East Edinburgh Development Company Timescale: With dvpt Cost: TBC Funding: Drum/ Gilmerton Station Road

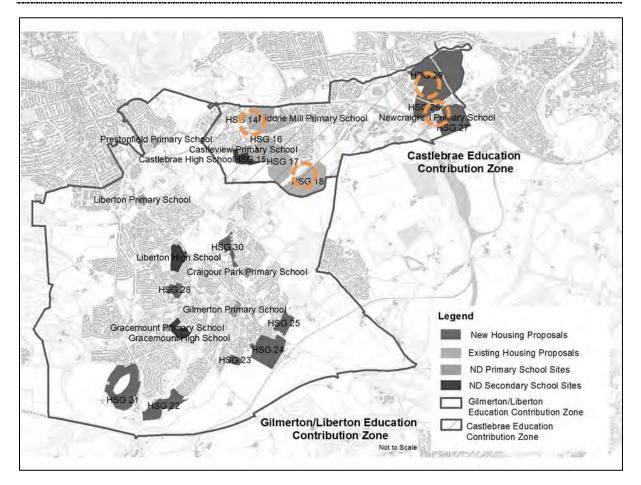
Who: NHS Lothian Timescale: With dvpt Cost: TBC Funding: Ellen's Glen

Delivery

Road

# Newcraighall (HSG 26 / 27) Brunstane (HSG 29) Craigmillar and Greendykes (HSG 14 -18)

# **Education Actions 1**



#### Action

#### **Option 1 - New Brunstane (ND) Primary School (SCH 9)**

• New 14 class Primary School and 40/40 nursery - Brunstane. LDP Safeguard.

# Option 2 – As option 1, but additional 2 class extension to Newcraighall (ND) Primary School

• Including all weather pitch

#### New Greendykes (ND) Primary School (SCH 3)

• A new 14 class (two-stream) primary school. LDP Safeguard.

#### Delivery

Who: CEC (safeguarding) Timescale: with dvpt Cost: £13,594,300\* Funding: CECZ

Who: CEC (safeguarding) Timescale: with dvpt Cost: £774,137\* Funding: Newcraighall applications. S75 contributions - share of £830,000

Who: CEC (safeguarding) Timescale: with dvpt Cost: TBC **Extension to Castlebrae High School** 

**Replacement Castlebrae High School (SCH 2)** 

Funding: CEC / PARC / S75 / developers / CECZ

Who: CEC (safeguarding) Timescale: with dvpt Cost: £10,256,873\* Funding: CECZ

Who: CEC (safeguarding) Timescale: No timescale for delivery. Cost: TBC Funding: CEC / PARC / S75 / developers

\*estimated costs

Road.LDP Safeguard.

# Newcraighall (HSG 26 / 27) Brunstane (HSG 29)

Extension to Castlebrae High to accommodate 255 additional

pupils from new LDP sites plus other pupil growth assumptions.

Replace the existing school on a new site at Niddrie Mains

#### **Transport Actions**

#### Action

#### Gilberstoun link (T8)

• LDP Safeguard for active travel.

#### Delivery

Who: CEC (safeguarding) Timescale: with dvpt Cost: Not established Funding: S75 / developers

# Newcraighall East (HSG 27)

#### **Transport Actions**

#### Action

#### Delivery

## Newcraighall to QMUC public transport link (T7)

- LDP Safeguard for appropriate public transport or active travel. Land not prejudiced by development or consent.
- Note, site to contribute towards delivery of Fork Kinnaird to QMUC link

Who: CEC (safeguarding) Timescale: 2010-2015 Cost: Not established Funding: S75 / developers

# W/ho·

# Brunstane (HSG 29)

#### **Transport Actions**

#### Action

#### Brunstane site-specific actions

- Improve pedestrian/cycle crossing facilities on Milton Road East and Newcraighall Road.
- Safeguard for link under the Newcraighall railway line.
- Increase cycle parking at Brunstane and Newcraighall Stations.
- Upgrade existing bus stops on Milton Road East.
- Increase frequency of direct city centre service and also to key local facilities, to achieve PT mode share.
- Review operation of A1/Newcraighall Road junction and help provide improvements, if deemed necessary.

## **Craigmillar / Greendykes**

#### **Transport Actions**

#### Action

#### **Greendykes Public Transport Link (T6)**

 LDP Safeguard for public transport. Contained within proposals for new Greendykes (HSG18) and Niddrie Burn Parkland (GS5) and ERI and BioQuarter (EMP2).

#### Delivery

Who: CEC (safeguarding) Timescale: with dvpt Cost: Not established Funding: S75 / developers

#### Delivery

#### Who: CEC

Timescale: Under construction Cost: Burn restoration -£8.5M. PTL £2.3M Funding: S75 / developers

Part 14/03416/PPP

#### **Craigmillar Transport Actions**

- Peffer Place / Duddingston Road West New Signalised Junction
- Greendykes Road / Niddrie Mains Road New Signalised Junction
- Craigmillar Castle Avenue / Niddrie Mains Road New Signalised Junction
- Duddington Road West / Niddrie Mains Road Upgrade of Junction
- Harewood Road/ Peffer Place closed/stopped up
- Craigmillar Town Square Pedestrian Improvements
- Wauchope Square Bus Stops
- East of Town Centre Bus Stops
- West of Town Centre Bus Stops
- Duddingston Rd West crossroads to Greendykes Rd Bus Priority Scheme
- Greendykes Road / The Wisp Bus Priority Scheme
- Greendykes Road Bus Priority Scheme
- Upgrade to National Cycle Route

#### **Shopping Actions**

Action

# Niddrie Mains Road, Craigmillar (S1)

• Redevelopment and enhancement of local centre at Niddrie Mains Road.

#### Delivery

Who: CEC (safeguarding) Timescale: with dvpt Cost: TBC Funding: CEC / PARC / S75 / developers

## Niddrie Mains (HSG 14)

#### **Site-specific Actions**

#### Action

• LDP allocates land for housing

#### Delivery

Who: Parc / Castle Rock Edinvar Association Timescale: TBC

## Greendykes Road (HSG 15)

#### **Site-specific Actions**

#### Action

• LDP allocates land for housing

#### Delivery

Who: Parc / Castle Rock Edinvar Association Timescale: TBC. Site will become available if Castlebrae High School closes.

## Thistle Foundation (HSG 16)

#### **Site-specific Transport Actions**

#### Action

Bus infrastructure improvements in the vicinity of the development
 £8500

#### Delivery

Who: Castlerock Edinvar Timescale: 38 units complete. Cost / Funding: S75 transport contribution collected

## Greendykes (HSG 17)

#### Site-specific Transport Actions

#### Action

• Transport - £500 per unit

#### Delivery

Who: PARC Timescale: TBC Cost: £28,500 - S75 contribution collected

## New Greendykes (HSG 18)

#### **Site-specific Transport Actions**

#### Action

- Public Transport Link and Niddrie Burn £1,250,000
- Bus infrastructure improvements £340,547
- Education New Greendykes primary £1,070,000
- Landscaping £500,000
- Open space £800,000

## Moredunvale (HSG 30)

#### **Transport Actions**

#### Action

• Direct Link to Moredunvale Road (T8)

#### Delivery

Who: Persimmon Homes Timescale: with dvpt Funding / Cost: S75 contributions collected

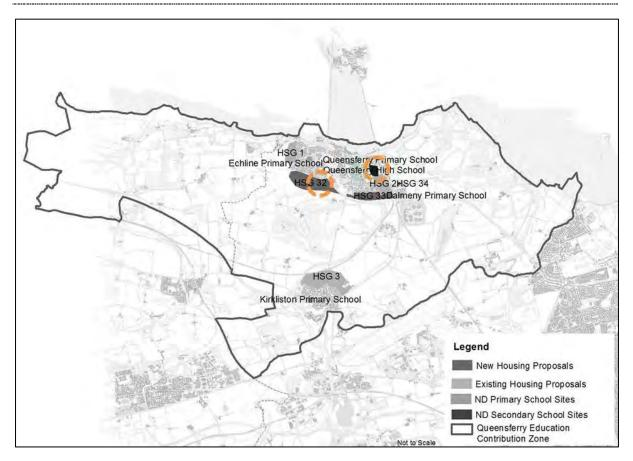
#### Delivery

Who: developer Timescale: With dvpt Cost: TBC Funding: CEC / Developer

# 5a Queensferry

## **Queensferry Housing Sites**

#### **Education Actions**



#### **Queensferry Education Contribution Zone**

#### Action

#### New Builyeon Road (ND) Primary School (SCH 10)

• New 14 class primary school and 40/40 nursery. LDP Safeguard.

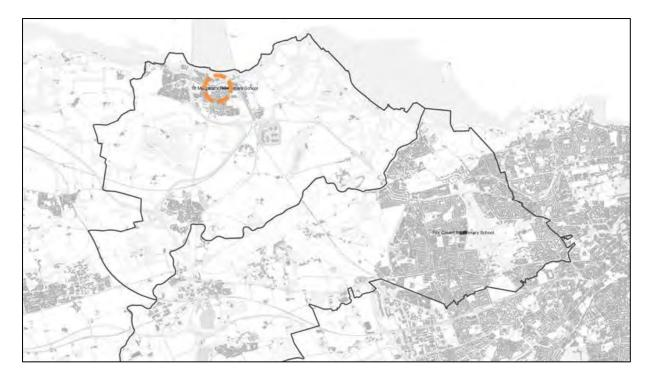
# Extension to Queensferry (ND) High School

• Extension to Queensferry High School to a new capacity sufficient to accommodate 232 additional pupils from new LDP sites plus other pupil growth assumptions.

#### Delivery

Who: Developers / CEC (safeguarding) Timescale: with dvpt Cost: £13,594,300\* Funding: QECZ

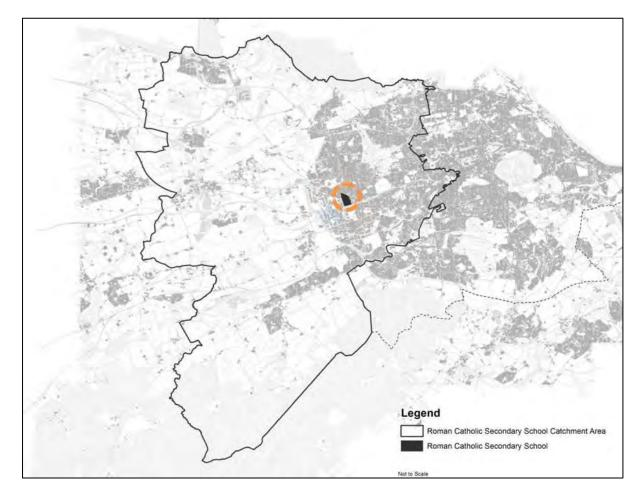
Who: CEC (safeguarding) Timescale: with dvpt Cost: £9,331,743\* Funding: QECZ



## 2 class extension to St Margaret's (RC) Primary School

• LDP Safeguard.

Who: CEC (safeguarding) Timescale: with dvpt Cost: £886,217\* Funding: CZ



#### Extension to St Augustines (RC) High School

 Additional capacity in St Augustine's RC High School - 17 pupils @ 10m2

\*estimated costs

#### Water and Drainage Actions

#### South Queensferry Waste Water Treatment Works

• Upgrade to WWTW to accommodate new development

Timescale: with dvpt Cost: £683,792\* Funding: QECZ / WEECZ

Who: QECZ / WEECZ

Who: TBC Timescale: with dvpt Cost: Funding:

## Springfield (HSG 1)

#### **Site-specific Actions**

#### Action

- LDP allocates land for housing.
- Opportunity to create a link road from Bo'ness Road to Society Road should be investigated.

## Agilent (HSG 2)

#### **Site-specific Actions**

#### Action

• LDP allocates land for housing.

#### Delivery

Who: Ediston Properties Ltd + West Register (Realisations) Ltd. Timescale: Planning permission granted

#### Delivery

Who: Scottish Government

Timescale: TBC

## **Builyeon Road (HSG 32)**

#### Site-specific Transport Actions

#### Action

- New footway and cycle path along frontage of site on south side of Builyeon Road.
- Provide pedestrian/cycle crossing facilities on Builyeon Road.
- Upgrade of existing external pedestrian/cycle routes, in particular a high quality pedestrian/cycle route to Dalmeny Station including a new route crossing the A90.
- Upgrade existing bus infrastructure facilities and provide new stops on Builyeon Road. Additional bus capacity and increased frequency of direct city centre service and also to key local facilities.
- Improved cycle parking at Dalmeny Station
- Enhanced car parking capacity at Dalmeny Station by adding new level.
- Implement TRO and physical measures for reduced speed limit on Builyeon Road.

## South Scotstoun (HSG 33)

#### **Site-specific Transport Actions**

#### Action

- High quality east/west cycle route through site to allow realignment of existing NCR running nearby.
- Additional cycle parking at Dalmeny Station.
- Enhanced car parking capacity at Dalmeny Station by adding new level.
- Upgrade existing bus stop facilities on Kirkliston Road, Scotstoun Avenue and in Dalmeny. Additional capacity and increased frequency of direct city centre service and also to key local facilities.

## Dalmeny (HSG 34)

#### Site-specific Transport Actions

#### Action

Upgrade bus stops in Bankhead Road / Main Street

#### Delivery

Who: Mrs M Bowlby 1992 Trust Timescale: TBC Cost: TBC Funding: Developer

#### Delivery

Who: Taylor Wimpey Timescale: TBC Cost: TBC Funding: Developer

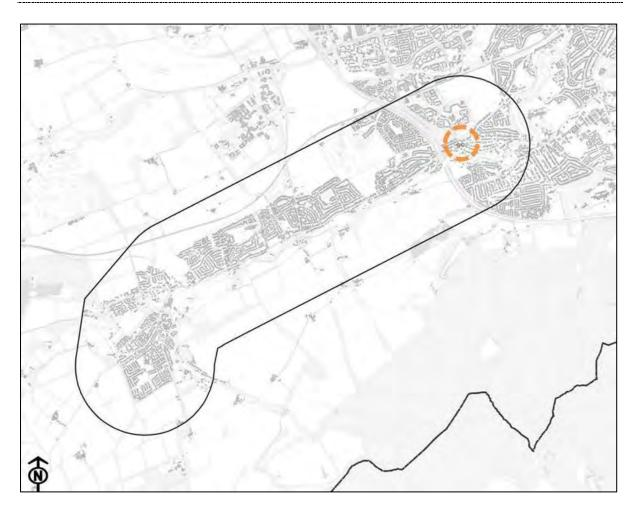
## Delivery

Who: Developer Timescale: TBC Cost: TBC Funding: Developer

# 5b South West Edinburgh

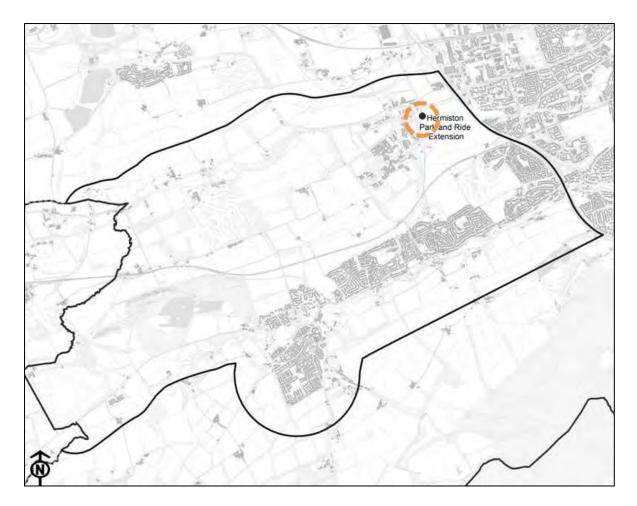
## South West Edinburgh Housing Sites

#### **Transport Actions**



#### **Gillespie Crossroads**

 Increase junction capacity based on increasing the efficiency of the traffic signals through installation of MOVA (Microprocessor Optimised Vehicle Actuation) Who: South West Edinburgh Housing sites Timescale: with dvpt Cost: £500,000 (est) Funding: BMTCZ

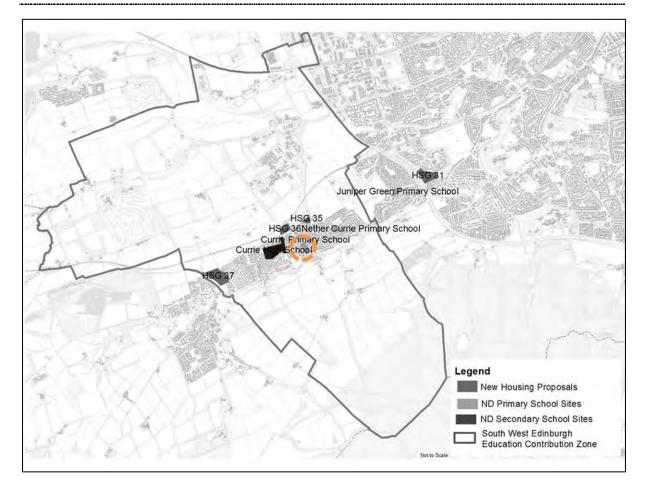


#### Hermiston Park & Ride

• Extension to Hermiston Park and Ride

Who: South West Edinburgh Housing sites Timescale: with dvpt Cost: £tbc Funding: HPRCZ

#### **Education Actions**



#### South West Edinburgh Education Contribution Zone

#### Action

#### 5 class extension to Currie (ND) Primary School (SCH10)

• LDP Safeguard.

#### Delivery

Who: CEC (safeguarding) Timescale: with dvpt Cost: £1,177,095\* Funding: SWECZ

## Riccarton Mains Road (HSG 35) only

#### Site-specific Transport Actions

 TRO and movement of 40mph speed limit zone on Riccarton Mains Road
 Who: Sudlow Trust Timescale: TBC

## Curriehill Road, Currie (HSG 36)

#### Site-specific Transport Actions

- Provide new footway along east boundary frontage (Curriehill Road) to link with existing footway network.
- Improve high quality pedestrian/cycle link to Curriehill Station (may involve upgrading existing link).
- Help provide additional cycle parking at Curriehill Station.
- Upgrade existing bus stop facilities in Riccarton Avenue.

## Newmills, Balerno (HSG 37)

#### Site-specific Transport Actions

- New footway along east frontage boundary
- Improved pedestrian/cycle crossing facilities on A70, in vicinity of Newmills Road junction may be requirement for signal control.
- Upgrade cycle routes between Newmills Road and Curriehill Station.
- Provide additional cycle parking at Curriehill Station
- Provide new bus stop facilities on A70, in vicinity of Newmills Road.
- Train extended car park at Curriehill Station.

#### Site-specific Greenspace Actions

• Newmills Park GS11 - 3 hectare linear park

## **Curriemuirend (HSG 31)**

#### Site-specific Greenspace Actions

• Clovenstone Drive open space upgrade (GS10)

Who: CEC Timescale: TBC

Who: Cala Homes

Timescale: TBC

Who: Cala Homes Timescale: TBC

#### **Other housing sites 3**C

## North Kirkliston (HSG 3)

#### Site-specific Transport Actions

- Traffic calming £110,000
- Road capacity £40,000 •
- Traffic signals maintenance £10,000
- Traffic signals £1,500 ٠
- Bus enhancement £100,000
- Bus re-routing £100,000 •
- Public realm £280,000
- Safer routes to school £30,000
- Forrester High cycle link (T8)

#### Site-specific Education Actions

New School S75 contribution: £4,900,000

## West Newbridge (HSG 4)

#### Site-specific Actions

- LDP allocates land for housing. Opportunity for housing-led Who: TBC regeneration in heart of Newbridge.
- Environmental concerns such as the proximity of the site to industrial uses and impact of aircraft noise must be addressed through a comprehensive master plan for the whole site.

### Hillwood, Ratho Station (HSG 5)

#### **Site-specific Actions**

LDP allocates land for housing. Opportunity for housing Who: TBC development and community facilities (either provided on site or Timescale: TBC elsewhere in Ratho Station).

## South Gyle Wynd (HSG 6)

#### **Site-specific Actions**

- Housing opportunity on site adjacent to Forrester's and St Augustine's High Schools.
- Who: Persimmon Homes Timescale: TBC

Forrester High cycle link (T8)

### Edinburgh Zoo (HSG 7)

Who: Walker Group Scotland Timescale: Planning permission granted and development underway.

Timescale: TBC

#### **Site-specific Actions**

• LDP allocates land for housing. Land on the western edge of the zoo which is no longer required for zoo purposes. **Who:** Edinburgh Zoo **Timescale:** TBC

## **Telford College, North Campus (HSG 8)**

#### Site-specific Transport Actions

• Transport (including bus shelter) £22,000

#### Site-specific Education Actions

• School contribution £33,801

## Telford College, North Campus (HSG 8)

#### Site-specific Transport Actions

• Link to Ferry Road Path (T9)

Who: Link Group Ltd And J Smart + Co (Contractors) Plc Timescale: Planning permission granted and development underway.

Who: Miller Homes

Timescale: TBC

#### City Park (HSG 9)

#### **Site-specific Actions**

• LDP allocates land for housing

Who: TBC Timescale: TBC

## Fairmilehead Water Treatment Plant (HSG 10)

#### Site-specific Transport Actions

- Tram £525,000
- Traffic signals £66,585
- Safer routes to school £8,877
- Cycling £44,389
- City car club £6,500

Who: BL Developments Ltd Timescale: Planning permission granted for the redevelopment of the former Scottish Water treatment works. The existing tanks have been decommissioned to make

the site suitable for housing use.

#### **Site-specific Education Actions**

• School contribution £19,269

## Shrub Place (HSG 11)

#### **Site-specific Actions**

• LDP allocates land for housing.

Who: TBC Timescale: TBC

Who: Places for People

Timescale:

## Lochend Butterfly (HSG 12)

#### Site-specific Transport Actions

- City car club £18,000
- Public transport and footway improvements in the vicinity of the development £45,000
- Permanent strengthening of the existing rail bridge on Easter Road at the junction of Easter Road and Albion Road and (two) in assiting with the provision of a new pedestrian bridge over the railway from the south development site and Moray Park Terrace in the event that the railway line is reinstated for use. £227,000
- TRO contribution £2,500
- Lochend Butterfly cycle link with new bridge (T8) £2,500

#### **Site-specific Education Actions**

• School contribution £32,042

## Eastern General Hospital (HSG 13)

#### Site-specific Transport Actions

- Upgrading of the existing signal controlled junction at Seafield Who: East & Midlothian Street / Seafield Road - £110,000
   NHS Trust
- Craigentinny Leith Links cycle link (T8)

Who: East & Midlothian NHS Trust Timescale: Proposals to retain three existing buildings (two of which are listed). Planning permission granted for

housing including 64 affordable units and a care home. The affordable housing is complete and comprises a mix of tenures.

#### **Site-specific Education Actions**

• School contribution £8,483

## Riccarton University Campus and Business Park (Emp 3)

• There is currently 20.28 hectares of undeveloped land available within Riccarton Research Park. Update Heriot Watt University Masterplan (2001)

Who: Heriot Watt University Timescale: TBC

# Replacement Portobello High School (SCH 1)

• Replacement Portobello High School

Who: CEC (safeguarding) Timescale: TBC Cost: TBC Funding: CEC

# 5e Other Active Travel Actions (T8)

## Action

## Delivery

•	West Approach cycle link	LDP Safeguard for active travel
•	Family Cycle Network Link along railway viaduct (multiple bridges required)	LDP Safeguard for active travel
•	North Meggetland – Shandon Link (includes bridge over railway)	LDP Safeguard for active travel
•	Donaldson cycle link	LDP Safeguard for active travel
•	Inglis Green cycle link, new Water of Leith Bridge	LDP Safeguard for active travel
•	Westfield Road – City Centre	LDP Safeguard for active travel
•	Gordon Terrace – Robert Burns Drive link path	LDP Safeguard for active travel
•	Barnton Avenue crossing	LDP Safeguard for active travel
•	To King's Buildings and Mayfield Road	LDP Safeguard for active travel
•	Astley Ainslie Hospital	LDP Safeguard for active travel
•	Pilrig Park – Pirrie Street	LDP Safeguard for active travel
•	Off road alternative NCR 75	LDP Safeguard for active travel
•	Ramped access from Canal to Yeoman Place	LDP Safeguard for active travel
•	Morningside to Union Canal link	LDP Safeguard for active travel
•	Fork Kinnaird to QMUC link	LDP Safeguard for active travel
•	Wisp to Fort Kinnaird link	LDP Safeguard for active travel

#### 5f **Other Greenspace**

## Dalry Community Park (GS1)

Action	Delivery
<ul> <li>Improve to standard and park realignment, to be delivered as part of development adjacent to park</li> </ul>	Who: CEC Timescale: Cost: £30,000 Funding: CEC / S75
Inverleith Depot (GS8)	

Action	Delivery
• Conversion of service depot into green space	Who: CEC
	Timescale: Awaiting
	outcome of review of
	depots and other service

depots and other service requirements. Cost: TBC Funding: CEC / S75

6 Policies	
Del 1, 2 and Hou 6 & 10	<ul><li>Maintain and update non-statutory planning guidance:</li><li>Developer Contributions and Affordable Housing</li></ul>
Del 3, 4, 5	Implement through LDP
Des 1 - 5, and 7 - 11 Hou 2 - 6	<ul> <li>Maintain and update non-statutory planning guidance:</li> <li>Edinburgh Design Guidance</li> <li>Guidance for Householders</li> <li>Guidance for Businesses</li> </ul>
Des 6	Maintain and update Sustainability Form (S1) in line with current Scottish Building Standards and other relevant policy and legislation.
Env 1 – 9	<ul><li>Maintain and update non-statutory planning guidance:</li><li>Listed Buildings and Conservation Areas</li></ul>
Env 10 – 22	<ul><li>Maintain and update statutory guidance:</li><li>Countryside and Green Belt development</li></ul>
Emp 1	Implement through LDP
Emp 2	<ul><li>Maintain and update supplementary guidance:</li><li>Edinburgh BioQuarter and SEW Parkland</li></ul>
Emp 3 – 10	Implement through LDP
Hou 1, 7 and 9	Implement through LDP
Hou 8	<ul><li>Maintain and update non-statutory planning guidance:</li><li>Student Housing</li></ul>
Ret 1, 2	Maintain and update supplementary guidance for 9 town centres
Ret 3 – 10	Implement through LDP
Tra 1 – 9	<ul><li>Maintain and update non-statutory planning guidance:</li><li>Street design guidance</li><li>Parking Standards</li></ul>
Tra 10 -11	Implement through LDP
RS 1 – 6	Implement through LDP
RS 7	<ul><li>Maintain and update non-statutory planning guidance:</li><li>Communications Infrastructure</li></ul>



# online - www.edinburgh.gov.uk/localdevelopmentplan email - localdevelopmentplan@edinburgh.gov.uk

Maps reproduced by permission of Ordnance Survey on behalf of HMSO. © Crown Copyright and database right 2013. All rights reserved. Ordnance Survey Licence Number 100023420.



You can get this document on tape, in Braille, large print and various computer formats if you ask us. ITS can also give information on community language translations. You can get more copies of this document by calling 0131 529 3500.

