

EE10480, February 2010

Forth Energy

Grangemounth Renewable Energy Plant

Figure 10.6

Ancient Scheduled Monuments

1. Bowhouse Circular Enclosure, Polmont

2. Antonine Wall, Mumrils, Sandy Loan

3. The Union Canal- river Avon to Greenway

4. Antonine Wall, Deanfield, temporary, Roman Camp

5. Antonine Wall, the bungalow, Roman camp

6. Nether Kiniel, Shell Middens and Antonine Wall

7. Inveravon Roman Camp

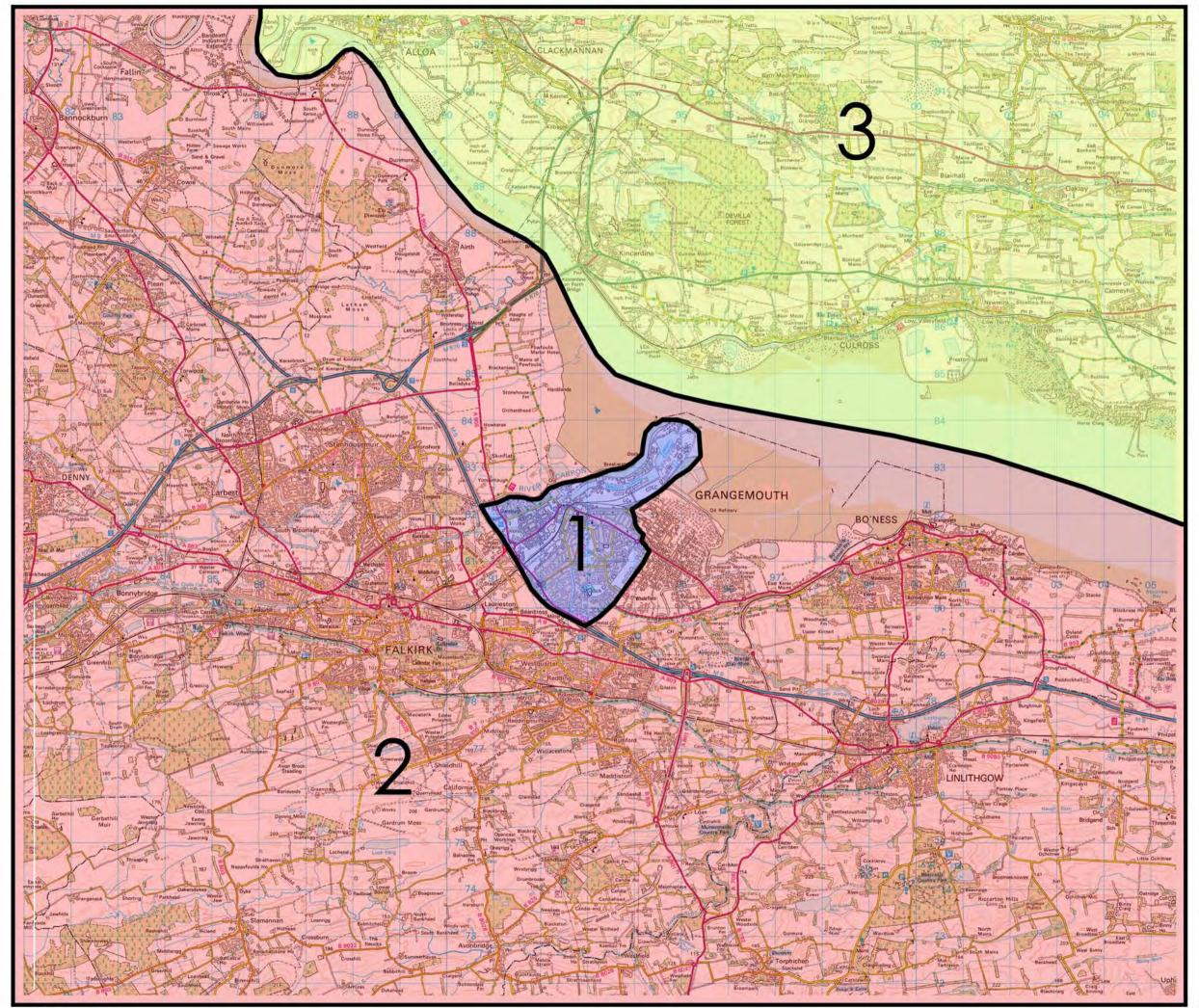
8. Kinneil House

9. Avondale House, palisaded enclosure

10. Lathallan enclosure

Antonine Wall Heritage site





Forth Energy

Grangemounth Renewable Energy Plant

Figure 10.7

Baseline Landscape Description

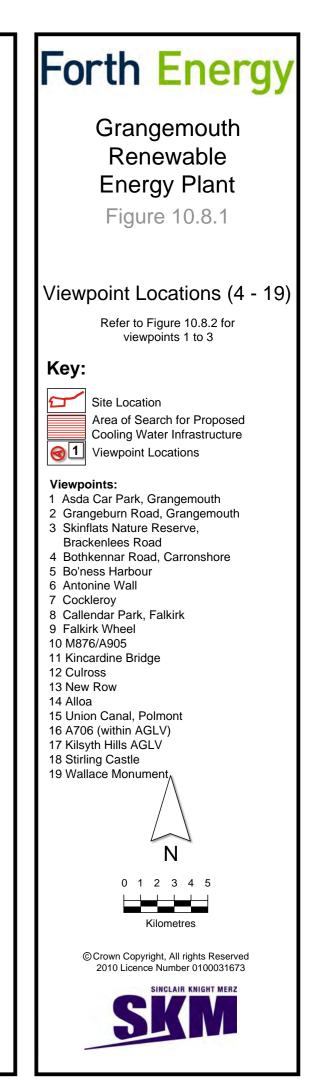
1. Grangemouth Town and Port

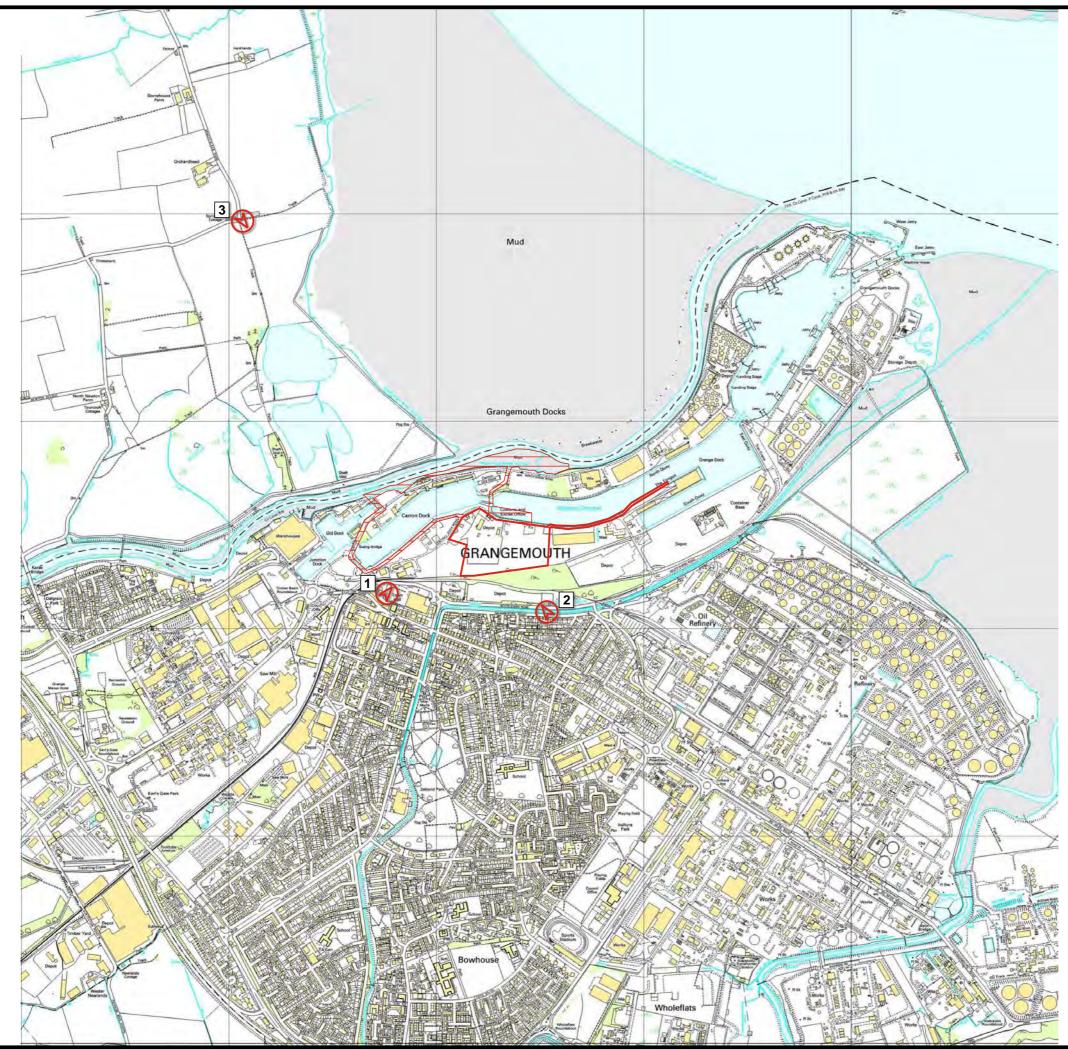
2. The landscape south of the Forth Estuary

3. The landscape north of the Forth Estuary









Drawing Issue A3, 27 July 2010

